

106 West 500 South Suite 101 Bountiful, Utah 84010-6203 801-292-4662 801-524-6320 fax

> CHAIR Dee C. Hansen

#### IDAHO COMMISSIONERS

Gary Spackman Kerry Romrell Curtis Stoddard

#### UTAH COMMISSIONERS

Eric Millis Blair Francis Charles W. Holmgren

#### WYOMING COMMISSIONERS

Sue Lowry Sam Lowham Gordon Thornock

ENGINEER-MANAGER
Don A. Barnett

#### **MINUTES**

# BEAR RIVER COMMISSION REGULAR MEETING ONE HUNDRED TWENTY-THIRD COMMISSION MEETING NOVEMBER 19, 2013

- **L.** Call to order The regular meeting of the Bear River Commission was called to order by Chairman Dee Hansen at 1:30 p.m. on Tuesday, November 19, 2013, at the Utah Department of Natural Resources building in Salt Lake City, Utah. This was the one-hundred and twenty-third meeting of the Commission. Hansen welcomed everyone to the meeting and asked that all in attendance introduce themselves. The Commission was pleased to welcome Eric Millis as the new Commissioner from Utah. An attendance roster is attached to these minutes as Appendix A.
- **I.B. Recognitions** There were recognitions made for two former members of the Commission. Gary Spackman noted that Marcus Gibbs had served as a commissioner from Idaho for a number of years and was replaced due to his position as a legislator for Idaho. Eric Millis reported that Dennis Strong had served as a commissioner from Utah for the past seven years and was being replaced as he was retiring from his position as Director of the Utah Division of Water Resources. Resolutions of appreciation were read for both Gibbs and Strong, and the Commission voted unanimously to accept these resolutions. The resolutions were signed by Commission members and will be sent to Marc Gibbs and Dennis Strong.
- **I.C. Approval of agenda** Chairman Hansen then addressed the agenda for the meeting. The agenda was approved without change, and a copy is attached to these minutes as Appendix B.
- **II. Approval of minutes of last Commission meeting** Hansen asked if there were any changes to the draft minutes of the previous Commission meeting held on April 10, 2013, in Salt Lake City, Utah. As there were no changes suggested, the minutes were approved.
- **III. Election of Secretary** Chairman Hansen explained that with Dennis Strong's retirement, it would be necessary to elect a new secretary to fill his place. Eric Millis was nominated to be the new Secretary of the Commission and was unanimously elected by the members of the Commission.
- **IV. Reports of Secretary and Treasurer** Randy Staker handed out sheets showing income and expenditures for FY2013 and for FY2014 to date (see Appendix C). He reported that at the end of FY2013, income plus the cash balance from the previous year totaled \$245,068.98. Expenses for the year totaled \$130,894.02, leaving a cash balance of \$114.174.96. He pointed out

that the income from water quality agencies included two payments from FY2012 which were actually received in FY2013, making the income a little higher than would be expected. For FY2014, expenses to date totaled \$88,654.60. There was a motion to approve the budget as presented. The motion was seconded and approved.

V.A. Report of the Technical Advisory Committee on depletions update effort - Don Barnett began by noting that the TAC had been working on the depletions update effort for about three years. He explained that the 1980 Amended Compact allowed some additional upstream storage and also some upstream depletions. It also allowed some depletions and storage in the Lower Division. With those allocations came the requirement that the states would estimate the depletions, and depletion limits were assigned by the Compact. The Compact required that the estimates be made using a Commission-approved procedure. That procedure was adopted in the early 1990s and included hiring university specialists from the three states to come up with a depletion estimate publication which was incorporated by the Commission into its procedures. As it had been 20 years since those depletion estimates were made, the TAC has been working on updating the estimates. Barnett showed the depletion estimates from 1990 and indicated that depletion categories included irrigation, municipal, industrial and reservoir evaporation. The procedures provide that the new acres be mapped and the acreage be determined and then multiplied by a depletion amount depending on the sub-basin. The process was to take 2009 aerial photography and use line work to identify each of the fields and then, through photography and field work, identify whether or not those fields are currently being irrigated. The TAC had to then wrestle with whether they would identify permitted acres or actual acres, and they ultimately determined to use developed acres. A comparison was then made of the 1976 base maps to the current findings. The states also refined the sub-basin boundary map. They tallied the acres within each of the sub-basins and multiplied them by the depletion rate per acre to come up with the full supply acre estimates. This was completed two years ago.

The states then turned to the issue of supplemental acres, which was more problematic. In the 1990 update effort, they simply took the number of supplemental acres and multiplied them by the depletion rate and then multiplied them by a shortage rate. Questions were raised relative to whether or not that was the best method. The states went back and went water right by water right to try to make a determination as to the amount of depletion associated with each of the water rights. Because of differences in data in each of the states and the methodology for collecting and measuring, each state needed to derive a different method for making those depletion estimates associated with supplemental acres. That included looking at some of their distribution records, pump records, water right files and interviewing irrigators.

As far as municipal depletions, Utah has a program with USGS where they tally and collect municipal water usage, so Utah relied on those data. Idaho and Wyoming used census data and multiplied those by a depletion amount per capita. On the industrial side there are only a handful of water rights in the states and so the TAC members reviewed the uses of each of those water rights and tallied the amount of diversion and estimated that all of those industrial water rights were 100 percent depletive.

On reservoir evaporation, the states simply looked at either new reservoirs or enlarged reservoirs and multiplied the increased surface area by an appropriate evaporation rate.

Barnett then turned some time over to each state to share their information and results. Jeff Peppersack from Idaho commented that mapping was a large effort for all of the states, but they felt

good about the tools used in coming up with the new irrigated acres. He felt that there is probably some debate between experts about what kind of depletion rate is appropriate for the Bear and that there could be as much as a 40 percent difference between what they are using and what other experts might say. It may boil down to the difference between actual and potential, with potential being defined as full water consumption under ideal conditions. His understanding was that the numbers used in the 1990s were more representative of actual depletions in the Bear, so the numbers could fall somewhere in-between. He felt that was important to Idaho, especially in the Central Division, because they are so close to their allocation limit. As to supplemental irrigation depletion, Idaho found that pumping records from Utah Power for a ten-year period provided the best data to determine annual flow. They were then able to estimate depletion by applying an irrigation efficiency number. He stressed that the results are only as good as the data used and that perhaps it would be good for them to work on improving water right records and flow measurements for the future. He noted on a map a couple of areas where water was diverted from an adjacent division that they needed to be aware of. He referred to a slide showing the various numbers from Idaho.

Todd Adams then gave the Utah report. With regard to the mapping process, he explained that the Division maps the State of Utah about once every six years, which was last done in 2009. They also do windshield surveys. Utah used the techniques that have already been referred to, and Adams noted that modern technology has helped to show a lot more detail which provided greater accuracy. They were able to correct errors that had been made years earlier. He reported that Utah does an M&I inventory every five years, which was last done in 2010. There was a big change in Cache Valley, with a lot of ground going out of production because of urbanization. He explained that the change in reservoir evaporation for Woodruff Narrows came from re-running a model that was used from 1976 to the early 80s, which included a lot of high water flows from a few years in the early 80s. They updated the water supplies and the data in the model to get a more accurate result. Adams mentioned that Utah had limited supplemental data. They used a mapping component and overlaid it with water rights information from the Division of Water Rights. They narrowed that down to a smaller amount of lands that have supplemental water supplies based on water rights. A group of people from Water Rights met with each land owner and determined the amount of supplemental use connected with each water right. He then showed Utah's results on a slide.

Jodee Pring reported for the State of Wyoming. As far as mapping, Wyoming used the same methods as the other states. She commended the GIS people for all the work they had done on this effort. They were able to resolve many discrepancies that existed from the 1990s to the present. As to supplemental depletions, Wyoming has the unique advantage of having diversion records for all of their water rights. The commissioners reviewed all of the diversion records for 2003-2012 and then inspected each of those rights. Using their own personal knowledge and interviews with irrigators, they calculated the days of use for each of those supplemental rights. They came up with a methodology using information from Bob Hill's report and adapted the Penman-Monteith reference calculated ET values from a couple of different weather stations and developed a depletion factor for an August alfalfa crop near Cokeville. They multiplied that depletion factor by the number of days the supplemental right was being used and the acreage it was irrigating. Pring referred to the Wyoming numbers on the slide.

Barnett summarized the report showing the depletion estimates versus allocations for the new 2009 update effort. He noted that the driving force in all of this and the frequency for which depletion updates need to be done has to do with the area above Stewart Dam in the State of Idaho.

The table shows about one-third of the depletion allocation yet remaining in that section of the river, with a much higher percentage in the rest of the divisions. He noted that these are the numbers they would look for the Commission to accept and use until the next depletion update effort in the future. Looking forward, they need to finalize the depletion memo to preserve it for history. The information will need to be included in the biennial report as required by the bylaws. Lastly, we need to look for ways of improving depletion estimates in the future. (A copy of the TAC's PowerPoint presentation is attached as Appendix D).

Chairman Hansen expressed appreciation from the Commission for the great work done by members of the Technical Advisory Committee on this effort. Sue Lowry mentioned that she appreciated the report to the Commission on all aspects of the update effort. She reported that the Management Committee had reviewed the draft report and felt that the numbers presented looked acceptable, while recognizing that different methodologies had to be used in each state. She stated that the Management Committee recommended that the Commission accept the report today, but give direction to the TAC to meet again fairly quickly and add a little bit of clarification to the text such that the description of how the numbers were calculated is clear for the TAC members that will pick up this effort in years to come. In a similar vein, to help those who come after us, it was suggested that the recommendation section be reviewed by the TAC and beefed up a little bit so that the procedures are clear, as well as any recommendations on how to make the estimates better in the future. With those recommendations, she felt the Management Committee was prepared to accept the report. She added that Gary Spackman came prepared with some thoughts or conditions to make note of, just recognizing the situation before us in 2013 as this report is accepted.

Spackman explained that in conferencing with the Management Committee and the Idaho TAC members, there was some concern about the limited additional depletions that are available to the State of Idaho above Stewart Dam. Those concerns were highlighted as the numbers from the three states came in. He noted that from the State of Idaho's computations, there is about a 60 percent additional depletion for those supplemental acres for water rights in the State of Idaho based on their method. His understanding is that for the State of Utah that percentage depletion is somewhere in the mid-30 percent area, and for the State of Wyoming that depletion number was about 10 percent. So the question that the State of Idaho has to ask themselves is why is their depletion number six times higher than Wyoming? There may be a number of reasons, but he was convinced that at least one of those reasons is that each of the states approached this in a different way. He spoke with the Idaho commissioners about what they wanted to do. The concern from the State of Idaho was that if they adopted a number that was a percentage depletion that much higher, somehow they would be penalizing themselves with a limited allocation. Based on those discussions with the commissioners and the fact that they are not exceeding the 2,000 acre-feet that they are allotted above Stewart Dam, Spackman came to the Commission meeting prepared to support adoption of these supplemental depletion numbers conditionally. Spackman passed out a copy of these conditions which is attached as Appendix E.

Lowry added that the Management Committee was in agreement that these three points are accurate. The states did have different methodologies in their computations, and it was agreed that taking another look at the supplemental piece of the whole depletion picture would be appropriate as it was probably the hardest and foggiest part of the effort. The Management Committee agreed that it would be fine to have these conditions reported into the record. There was a motion to accept the report on the depletion update, including the conditions presented, with the understanding that the TAC would do a little further text cleanup by February 1, 2014. The motion passed.

**V.B.** Changes to the depletion procedures – Lowry explained that along with the completion of the depletion estimate, the method for calculating supplemental shortage is not in line with the Commission's procedures. There are a number of procedures that have been adopted by the Commission over the years. It was determined that the procedures should be better organized and standardized. As part of that process, the procedure for calculating supplemental shortage would be updated. A draft of that procedure has been prepared for review. Memorandum BR2013-33 regarding potential updates to the Commission's procedures was sent out to the Commission and the TAC prior to the Commission meeting. As the TAC had not had sufficient time to review the procedures and the changes made, it was felt that they should make that review and be prepared to present the revised procedures for adoption by the Commission at its April 2014 meeting. This was presented as a motion which was approved by the Commission.

VI. Report on other activities of the TAC – Barnett noted the assignments just made to the TAC to finish up the depletion effort and the update of the procedures. Additionally, the TAC will look at procedures on the Lower Division water delivery schedule and the Bear Lake/Mud Lake equivalency. The TAC will also look at losses in the Central Division and the stream gaging program. Lowry added that the TAC had been exploring the topics of crop mix and ET rates and the Management Committee would like the TAC to prepare a short report on these two topics. The Management Committee would then decide what, if any, future assignment might be given on those topics.

<u>VII. Paris Hills Development</u> – Chairman Hansen then turned the time over to David Kramer, Vice President and General Manager of Paris Hills Agricom, to report on the Paris Hills development project. This project is a new underground phosphate operation located between the towns of Paris and Bloomington, Idaho. His PowerPoint presentation is attached as Appendix F.

As part of the project there is a significant amount of groundwater that will have to be pumped out of the ground in advance of mining. They would pump from up to 17 wells, with a peak predicted discharge of 16,500 gallons per minute. The pumped water would be piped to an injection well location approximately two miles to the east into the Salt Lake Formation at a depth of about 2,000 feet. Answering a question, Kramer explained that there would be some subsidence over the mine at the shallower depths, but probably not deeper into the mine. As the ground above the mine area is strictly pasture land, he felt there would be little impact to the surface area.

With relation to water management, there is a groundwater monitoring network with two piezometers installed at each of eight bore holes targeting the formations above and below where the mining would take place. They have constructed six monitoring wells and have drilled one production well, with a second one planned, and will be doing some pump tests. They have been collecting groundwater data on the monitoring wells since December of 2012. The groundwater that will be removed from the project area is of drinking water standards. The water from the valley floor is a little bit lower in quality, but still good.

Paris Hills has contracted with Whetstone Associates to do some studies concerning the hydrology of the project. They came on board in 2011, with Scott Effner heading up the hydrology program. Effner then made a presentation focusing on the geology and hydrology of the project. His PowerPoint is attached as Appendix G. As he was discussing the regional flow of water and the discharge areas, Barnett asked where the discharge point of the intercepted water would ultimately be. Effner said they were still working on understanding and defining that, but that it would be a

significant distance away from the mining area. Barnett wondered if the modeling efforts they are doing would pinpoint that a little better. Effner responded that it would not be part of the domain for the numerical model as it would force the scale to be too large for their simulation. It will, however, be part of the overall hydrologic analysis of the project as they would definitely be looking at the water balance for the basin. Barnett stressed that even though this is a non-consumptive operation, the difference as to where the discharge will actually end up compared to where it would have been is critically important to the operations of the three states involved. Barnett asked what kind of pressures would be required to inject 36 cfs. Effner responded that they had not done a full analysis on that. Part of it will be governed by the carrying capacity of the formation and the gravity flow of the mine. Barnett asked if they anticipate doing a pump test or an injection test on the receiving aquifer to which Effner responded that they will definitely do that and that they still have work to do on the characterization of the injection well field area.

Another person noted that over a period of ten years, they would be injecting over a quarter of a million acre-feet of water. Questions were asked as to where all of that water would go and if it would surface again. Effner responded that the injection well area covers a large area (four miles from north to south) and that the water would stay in the overall groundwater system of the basin. The local horizon would have to move out laterally along the basal conglomerate. Some of it will go down a bit along that horizon, but it's going to have to spread out away from the center. He didn't think the water would be lost, but would surface. He explained that on a local scale, the two flow systems are fairly well isolated, with little seepage going back and forth, but on a larger basinwide scale, these features all sort of come into each other, so that water remains within the aquifer systems in the basin. He also noted that they are monitoring local wells in the area, and Paris Hills has made a commitment to mitigate any impact to wells in the areas. They don't expect any impact to wells east of the mine, but the small number of wells in the Wells Formation directly north or south of the mine would be more likely to be impacted.

Spackman asked what applications they expect to file with the State of Idaho. Effner replied that the permits they will need from the Idaho Department of Water Resources are basically related to well installation and permitting. It was noted that they would probably consume about 275 gal/min for moisture in the rock leaving the property. They don't intend to apply for a new water right, but rather to buy a local water right and transfer the use to their project. Commissioner Spackman indicated that they had better have a discussion with him.

VIII. FWS water conservation efforts in the Bear River – Sharon Vaughn, Deputy Refuge Manager at the Bear River Migratory Bird Refuge in Brigham City, Utah, made a presentation on the Bear River Watershed Conservation Area (see Appendix H). She explained that the mission of the U.S. Fish & Wildlife Service is "working with partners to conserve, protect and enhance the fish, wildlife and plants and their habitats for the United States, the American people and for future generations." This project is the "with partners" part of the effort. Water is the life blood for sustaining three national wildlife refuges and a waterfowl production area, so they need adequate water of good quality to maintain those wildlife populations. Vaughn explained that the Bear River Migratory Bird Refuge is part of the Great Salt Lake ecosystem and is globally significant to migratory birds. The Bear River watershed habitat also supports numerous other animals and fish. Population growth in the area is quickly increasing which results in a greater demand for water. This, along with climate change and conversion of irrigation water to domestic and industrial use, will affect water availability and quality. They have worked on studies, models and conservation plans for the area. The plans have been approved and they are looking for funding. They are seeking perpetual conservation easements with willing sellers. There is a lot of interest in the

program from landowners and many entities in the three states are expressing their support. They are trying to get the word out through outreach efforts.

Barnett expressed appreciation to Vaughn for her presentation to the Commission and for the efforts of the U.S. Fish & Wildlife Service to maintain communication with the Commission on their projects and efforts.

The Commission then took a short break.

**IX.** Records & Public Involvement Committee report – Charles Holmgren reported that the Records & Public Involvement Committee had met earlier and discussed the Comprehensive Conservation Plan by FWS at the Mud Lake area. They appreciate the renewed efforts by FWS to recognize the role of the Commission in the Bear River Basin and keep an open communication between both entities. The Committee looked at the possibility of combining a symposium at Mud Lake with the annual Commission meeting in April. After discussion, it was suggested that the Commission should go ahead with their annual meeting in April as planned and then look at the possibility of the symposium later when the weather would be better. They asked for guidance from the Commission as to the possible symposium at Mud Lake and the involvement of the Commission in that event. It was agreed that the two items should be held separately as suggested and that the symposium might be best held in late May or early June.

The Committee discussed the Watershed Information System site that is maintained by Utah State University. This site was made possible by a grant from the EPA, which should be acknowledged on the site. The Committee also discussed stream gaging issues, and Holmgren noted that there would not be any fee increases in the coming year. Water quality agencies from the three states are still contributing to the funding for these gages. There was talk about including canal measurement and real time data in future biennial reports as that information becomes more reliable. He noted that Wyoming is taking measurements at Woodruff, Sulphur Creek and Whitney Reservoirs to check on capacities and drawdowns.

Holmgren reported that the 17<sup>th</sup> Biennial Report was completed and presented to the Committee, and copies were given to the three states and sent to the President. It will also be available on the Commission website for the general public. Data is being gathered for the 18<sup>th</sup> Biennial Report, and the Commission members were asked for ideas for pictures which could be used for the cover of the report.

The Committee reviewed the Commission's policies and procedures. Don Barnett had gone through the procedures to organize them, standardize the format and make necessary changes as a result of the update on depletions. The Committee recommended that these format and organizational changes to the policies and procedures be approved by the Commission, with the understanding that there would be minor edits as they finish the depletion update. The Commission agreed with this recommendation.

**X. Operations Committee report** – Sam Lowham reviewed items discussed in the Operations Committee. The Upper Division distribution was not formally regulated in 2013. Woodruff Narrows and Whitney Reservoirs did not fill. The Central Division was formally regulated beginning in late May.

Connely Baldwin gave a summary on Bear Lake operations (see Appendix I). It was a very dry year, but they were able to meet peak demand downstream. They had some concerns over contracts by the end of the season, but they had enough natural flow to cover that. He reported that there was a drawdown on Alexander Reservoir in August for repairs, which was refilled. Cutler Reservoir was also drawn down, beginning in mid-October and continuing into early 2014, for spill gate repairs. Baldwin noted that with a normal snow pack and runoff over the winter, the 2014 allocation would probably the same as 2013. Even with a worst-case scenario, the irrigation allocation would be close to a full allocation as the lake is still high enough to accommodate that.

Regarding Commission procedures, Lowham noted that the Operations Committee did instruct the TAC to look at the Mud Lake/Bear Lake Equivalency due to the sediment and new dikes. They are also to look at the delivery schedule on the Lower Division. The Committee also discussed new water proposals of interest, with Paris Hills being the main one.

XI. Water Quality Committee report – Jack Barnett substituted for Walt Baker in giving the report from the Water Quality Committee. He noted that many of the items of discussion had already been addressed. Highlights of the meeting included the following: The water quality agencies will continue to fund the WIS at Utah State University to keep it active, and Mike Allred will be heading up a committee that will interface with the staff at Utah State. The water quality agencies will also continue to contribute to the Commission's stream gaging effort, as had been reported earlier. He felt it was important to know that the water quality agencies are also doing water quality monitoring four times a year through the basin. They now have six years of records, and he noted that this information has been helpful to Idaho as they were working on parameters in water quality standards on their portion of the Bear River.

The Water Quality Committee spent a good deal of time with the FWS discussing the CCP report for the Bear Lake Refuge. The term "water management plan" is used in the report, and the Refuge Manager is charged with leading out on preparing it. The Water Quality Committee will continue to shepherd this effort, and it is likely that FWS will be invited to participate in the Mud Lake Symposium in the spring. The TAC is also urged to look at what this water management plan might be and then report back to the Commission on any developments.

<u>XII. Management Committee report</u> – Sue Lowry explained that everything discussed in the Management Committee meeting has been covered in other agenda items, so she had nothing further to present.

**XIII.** Engineer Manager's report – Don Barnett noted that all of his items of interest had also been covered earlier in the meeting.

XIV. State Reports - Wyoming - Lowry reported that the Supreme Court litigation between Wyoming and Montana was currently at trial, and the State Engineer and staff have spent lots of time in preparation for the trial. They were hopeful that the trial would be completed by early December. On another topic, Lowry reported that they don't have a lot of groundwater usage for irrigation purposes. In the eastern part of Laramie County, the State Engineer has put a moratorium on any high capacity wells in that area. There is a consultant on board who is preparing a report on the subject. Much of this was driven not by irrigation, but by an interest in industry to actually drill wells in Wyoming to take water for oil and gas work in northern Colorado. That moratorium will likely be reviewed soon. There was another case where a water commissioner north of Cheyenne got a call to regulate a well for the benefit of a senior surface

water right. This action was overturned by the superintendent in that division. His action was appealed to the State Engineer. All of this led to a groundwater order being issued, which was quite detailed. The bottom line is that during these dry conditions, there are a lot more groundwater/surface water interactions which have to be dealt with using the authority provided by state statutes.

**XIV. State Reports – Idaho** – Gary Spackman had nothing he felt he needed to share with the group.

<u>XIV. State Reports – Utah</u> – Eric Millis reported that Utah continues to do planning work on their Bear River water development project which is four or five years away. The cloud seeding contracts are about done and they are looking forward to many good storms this winter. In the Logan to Smithfield area, construction of the Cache Highline Canal replacement project is about finished and the project operated very well this last year. The anticipated savings of 8,000 acre-feet has helped ensure that users in the area had plenty of water even in the dry year.

XIV.A. Activities of the Bear River Water Users Association – Carly Burton commented on the very dry year and noted that in addition to the low runoff, the relentless heat of the summer made things even worse. As the Association dealt with the drought conditions and considered the possibilities that came with the drought, they met and considered contingency plans. He felt it would be wise to be more creative in finding ways to deal with these dry years, while keeping within the legal constraints of the Compact and Settlement Agreement. Burton suggested that the Association was anxious to work with PacifiCorp, the irrigators and others involved to find the best way to use and optimize the storage water allocation among the users. They would like to have a plan in place to ensure that Bear River Water Users Association members can survive and get their crops watered.

XIV.B. Bear Lake Watch - Claudia Cottle represented Bear Lake Watch. She reported that Merlin Olsen, past president of Bear Lake Watch, always hoped that there could be sound, scientific data to guide the stewardship of Bear Lake and use that to make decisions rather than relying on emotion or intuition. In his honor, a research fund has been created which is funded through a golf tournament, the Merlin Olsen Summer Classic. This has been going on for two years, and there is about \$65,000 in the fund that will go toward research. This is intended to be a fund that is overseen by the Bear Lake Science Advisory Team (BLAST). They will be meeting with the Bear Lake Watch Board and consulting with Bear River Water Users, the power company, Utah State University and others that have knowledge of Bear Lake. They have contracted with the Quinney Natural Resources Library at Utah State. They have started to compile a library of all the scientific papers, data, etc. on Bear Lake. They will prepare a synopsis of the materials for use in this project. The team will research what is known, and continue to work as a Bear Lake community to utilize these funds in a manner that will help everyone with their stewardship of Bear Lake. They may use some of those funds to sponsor the Mud Lake Symposium.

**XVI. Next Commission meeting** – Chairman Hansen noted that the next Commission meeting was scheduled for April 15, 2014.

The meeting was then adjourned.

#### ATTENDANCE ROSTER

# BEAR RIVER COMMISSION ANNUAL MEETING

Utah Department of Natural Resources Building Salt Lake City, Utah November 19, 2013

#### **IDAHO COMMISSIONERS**

Gary Spackman Kerry Romrell Curtis Stoddard

#### WYOMING COMMISSIONERS

Sue Lowry Gordon Thornock Sam Lowham Jade Henderson (Alternate)

#### **FEDERAL CHAIR**

Dee Hansen

#### **UTAH COMMISSIONERS**

Eric Millis Charles Holmgren Blair Francis Joe Larsen (Alternate) Norm Weston (Alternate)

#### **ENGINEER-MANAGER & STAFF**

Don Barnett Jack Barnett Donna Keeler

#### **OTHERS IN ATTENDANCE**

#### **IDAHO**

Josh Hanks, Watermaster James Cefalo, Department of Water Resources Jeff Peppersack, Department of Water Resources Liz Cresto, Department of Water Resources

#### UTAH

Will Atkin, Division of Water Rights Carl Mackley, Division of Water Rights Todd Adams, Division of Water Resources Randy Staker, Division of Water Resources

#### WYOMING

Mike Johnson, State Engineer's Office Don Shoemaker, State Engineer's Office Kevin Payne, State Engineer's Office Jodee Pring, State Engineer's Office

#### **OTHERS**

Connely Baldwin, PacifiCorp Energy Claudia Conder, PacifiCorp Energy Cory Angeroth, U.S. Geological Survey Ben Radcliffe, Bureau of Reclamation Sharon Vaughn, Fish & Wildlife Service Mitch Poulsen, Bear Lake Regional Commission David Cottle, Bear Lake Watch Claudia Cottle, Bear Lake Watch Carly Burton, Bear River Water Users Association Randy Budge, Bear River Water Users Association
Darin McFarland, Bear River Canal Company
Bob Fotheringham, Cache County
Adrian Hunolt, Whitney Reservoir
Dennis Strong, Davis County
Dave Kramer, Paris Hills
Jim Geyer, Paris Hills
Aaron Trevino, Paris Hills
Scott Effner, Whetstone Associates
Scott Clark, Barnett Intermountain Water Consulting

#### BEAR RIVER COMMISSION ANNUAL MEETINGS November 19, 2013

Water Quality Committee Meeting
Utah Department of Environmental Quality
195 North 1950 West
Salt Lake City, Utah

All Other Meetings
Utah Department of Natural Resources
1594 West North Temple
Salt Lake City, UT

#### **COMMISSION AND ASSOCIATED MEETINGS**

#### November 18

10:00 a.m. Water Quality Committee Meeting – Red Rock Conference Room Burnell

#### November 19

9:00 a.m.	Records & Public Involvement Committee Meeting – Room 314	Holmgren
10:00 a.m.	Operations Committee Meeting – Room 314	Lowham
11:30 p.m.	Informal Meeting of Commission – Room 314	D. Barnett
11:45 p.m.	State Caucuses and Lunch	Spackman/Millis/Lowry
1:30 p.m.	Commission Meeting – Main Floor Auditorium (Rms. 1040/1050	) Hansen

#### PROPOSED AGENDA ANNUAL COMMISSION MEETING

#### November 19, 2013

**Convene Meeting:** 1:30 p.m. **Chairman:** Dee Hansen

I.	<ul><li>Call to order</li><li>A. Welcome of guests and overview of meeting</li><li>B. Recognitions</li><li>C. Approval of agenda</li></ul>	Hansen
II.	Approval of minutes of last Commission meeting	Hansen
III.	Election of Secretary	Hansen
IV.	Reports of Secretary and Treasurer  A. 2013 budget closeout  B. 2014 expenditures to date  C. Other	Secretary/Staker
V.	<ul> <li>Report of the Technical Advisory Committee on depletions update effort</li> <li>A. Depletions update efforts</li> <li>B. Changes to the depletion procedures</li> <li>C. Direction from the Commission</li> </ul>	Barnett Lowry Lowry
VI.	Report on other activities of the TAC	Barnett
VII.	Paris Hills Development	Kramer
VIII.	FWS water conservation efforts in the Bear River	Vaughn
BREA	ıK	
IX.	Records & Public Involvement Committee report A. Adoption of revised procedures	Holmgren
X.	Operations Committee report  A. Committee meeting  B. Operations in 2013  C. PacifiCorp operations	Lowham Baldwin
XI.	Water Quality Committee report	Baker
XII.	Management Committee report	Lowry
XIII.	Engineer-Manager's report	Barnett
XIV.	State reports A. Wyoming B. Idaho C. Utah	Lowry Spackman Strong

XV. Other / Public comment
A. Activities of the Bear River Water Users Association
B. Bear Lake Watch
C. Other

Hansen
Burton
Cottle

XVI. Next Commission meeting (Tuesday, April 15, 2014) Hansen

**Anticipated adjournment:** 4:00 p.m.

#### STATEMENT OF INCOME AND EXPENDITURES

FOR THE PERIOD OF July 1, 2012 to June 30, 2013

INCOME	CASH ON HAND	OTHER INCOME	FROM STATES	INCOME
Cash Balance 07-01-12 State of Idaho State of Utah State of Wyoming Water Quality US Fish & Wildlife Interest on Savings	103,579.01	- - - 12,778.00 7,809.97 902.00	40,000.00 40,000.00 40,000.00	103,579.01 40,000.00 40,000.00 40,000.00 12,778.00 7,809.97 902.00
TOTAL INCOME TO . 30-Jun-13	103,579.01	21,489.97	120,000.00	245,068.98

#### DEDUCT OPERATING EXPENSES

		APPROVED BUDGET	UNEXPENDED BALANCE	EXPENDITURES TO DATE
Stream Gaging/USGS Contrac	ct	55,660.00		55,660.00
SUE	BTOTAL	55,660.00	-	55,660.00
EXPENDED THROUGH COMMISSIO	NO			
Personal Services BIW Travel (Eng-Mgr) Office Expenses Printing Biennial Report Treasurer Bond & Audit Printing Realtime Web Hosting Clerical Contingency		60,500.00 1,200.00 1,600.00 1,000.00 1,400.00 1,600.00 8,400.00 5,000.00 3,000.00	(0.04) 113.93 1,038.42 1,000.00 1,300.00 829.66 1,184.01 - 3,000.00	60,500.04 1,086.07 561.58 - 100.00 770.34 7,215.99 5,000.00
SUE	BTOTAL	83,700.00	8,465.98	15,234.02
TOTAL EXPENSES		139,360.00	8,465.98	130,894.02
CASH BALANCE AS OF 06/30/1	13			114,174.96

#### DETAILS OF EXPENDITURES

FOR PERIOD ENDING June	2 30, 2013	
754 755	STONEFLY TECH BIWC	1,800.00 15,427.93
756	USGS	55,660.00
757	STONEFLY TECH	1,800.00
758	BIWC	5,125.69
759	BIWC	6,078.63
760	VOID	
761	STONEFLY TECH	1,800.00
762	BIWC	13,408.96
763	BIWC	6,025.70
764	C N A SURETY	100.00
765	STONEFLY TECH	15.99
766	VOID	
767	BIWC	5,529.36
768	VOID	
769	STONEFLY TECH	1,800.00
770	BIWC	5,135.37
771	VOID	
772	VOID	
773	BIWC	10,909.98
774	BIWC	53.45
775	BIWC	222.96
	TOTAL EXPENSE	130,894.02
	BANK RECONCILIATION	
Cash in Bank per State Plus: Intransit Less: Outstandin	Deposits	13,817.98
Total Cash in Bank		13,817.98
Plus: Savings Acc	ount-Utah State Treasurer	100,356.98
TOTAL CASH IN SAVINGS	AND IN CHECKING ACCOUNT	114,174.96

#### STATEMENT OF INCOME AND EXPENDITURES

FOR THE PERIOD OF July 1, 2013 to November 13, 2013

INCOME		CASH ON HAND	OTHER INCOME	FROM STATES	INCOME
Cash Balance 07- State of Idaho State of Utah State of Wyoming		114,174.96		40,000.00 40,000.00 40,000.00	114,174.96 40,000.00 40,000.00 40,000.00
Water Quality			3,236.00	-,,,,,,,,,,,,,,,,,,,,,,,,,,,,,,,,,,,,,,	3,236.00
US Fish & Wildli Interest on Savi			262.34		262.34
TOTAL INCOME TO	-Nov-13	114,174.96	3,498.34	120,000.00	237,673.30

#### DEDUCT OPERATING EXPENSES

		APPROVED BUDGET	UNEXPENDED BALANCE	EXPENDITURES TO DATE
Stream Gaging/USGS Con	tract	57,120.00	-	57,120.00
	SUBTOTAL	57,120.00	-	57,120.00
EXPENDED THROUGH COMMI	SSION			
Personal Services Travel (Eng-Mgr) Office Expenses Printing Biennial Report Treasurer Bond & Audit Printing Realtime Web Hosting Clerical Contingency	BIWC	61,100.00 1,200.00 1,600.00 1,000.00 1,400.00 1,600.00 8,400.00 6,000.00	35,641.65 798.35 1,465.00 1,000.00 1,400.00 1,300.40 4,800.00 4,360.00 2,000.00	401.65 135.00 - - 299.60 3,600.00
	SUBTOTAL	84,300.00	52,765.40	31,534.60
TOTAL EXPENSES		141,420.00	52,765.40	88,654.60
CASH BALANCE AS OF 11/	13/2013			149,018.70

#### DETAILS OF EXPENDITURES


#### FOR PERIOD ENDING November 13, 2013


776	BIWC	10,183.34
777	STONEFLY TECH	1,800.00
778	BIWC	5,639.22
779	USGS	57,120.00
780	STONEFLY TECH	1,800.00
781	BIWC	6,328.46
782	BIWC	5,783.58


TOTAL EXPENSE 88,654.60


#### BANK RECONCILIATION

Cash in Bank per Statement 11/13/13	8,399.38
Plus: Intransit Deposits	
Less: Outstanding Checks	
Total Cash in Bank	8,399.38
	1.10 610 00
Plus: Savings Account-Utah State Treasurer	140,619.32
	140 010 70
TOTAL CASH IN SAVINGS AND IN CHECKING ACCOUNT	149,018.70

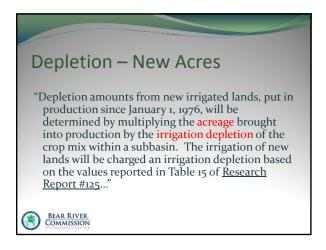






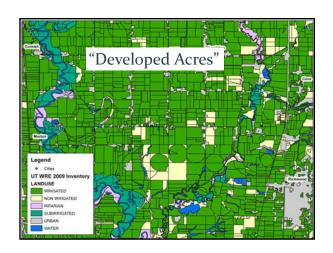


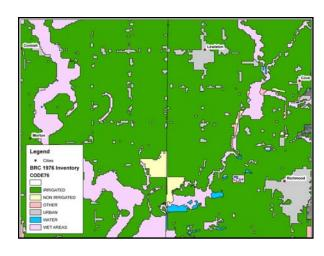


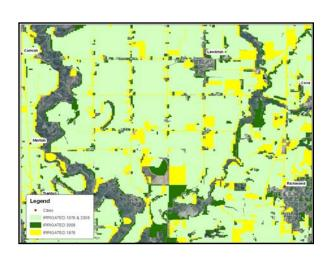


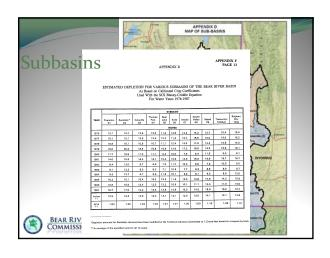












# Irrigation - Supplemental Acres • In 2009 multiplied acres by a subbasin shortage rate

- from a 1972 USU report
- April 2013 instructed TAC to find a more current and water right specific method
- Each state reviewed their list of supplemental water rights and estimated usage based on:
  - Distribution records
  - Pump records
  - Water right files
  - Interviews with irrigators



# **M&I** Depletion Estimates

- Municipal Depletion Estimates
  - Water use data
  - Census data
- Industrial Depletion Estimates
- Review of each water right
- Generally estimate 100% depletion



## Reservoir Evaporation

• Each state reviewed reservoirs constructed or enlarged since 1976 and multiplied the surface area by the an appropriate evaporation rate.



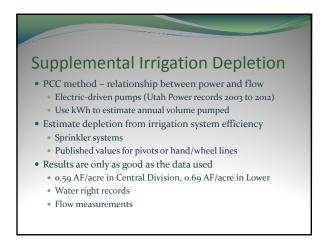
### State Issues and Results

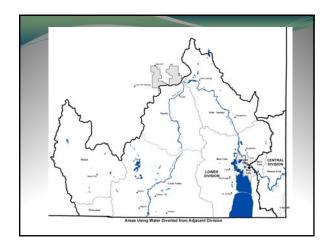
#### Idaho - Issues/Solutions

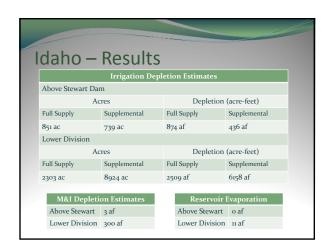
- Mapping
- Lands outside of basin
- · Limited supplemental pumping data


#### Mapping

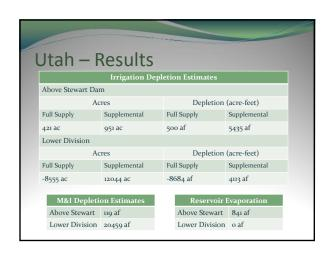
- Similar issues and resolutions between states
- Good imagery and tools available to identify new irrigated acres
- Depletion values for irrigated acres
  - "Actual" ET vs potential ET (expert opinions)
  - Potential ET does not represent field conditions
  - Is "actual" ET a moving target (changes in crop types, better water application, fertilizer)?
  - Higher depletion values reduces remaining allocation







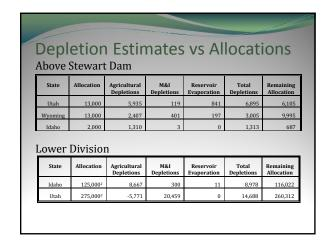
















#### **Bear River Supplemental Depletions**

#### Suggested Conditions for Inclusion in Depletion Totals

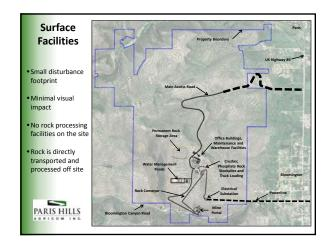
- The Bear River Commission recognizes that the methods to determine supplemental depletions employed by each of the states that are party to the Bear River Compact are significantly different and each may have inherent weaknesses in determining the actual depletions from supplemental water use. These differences in the methods for determining supplemental depletions likely contributed to a large disparity between the amounts of total depletion attributable to supplemental use calculated for each state.
- A change to any of the components of the Bear River Compact depletion analysis, including, but not limited to the net depletion per acre for irrigation or number of acres irrigated, shall automatically trigger a redetermination of supplemental depletions by the states that are parties to the Bear River Compact.
- The states that are party to Bear River Compact commit to cooperatively developing a more uniform method of determining supplemental depletions that will create confidence in the accuracy of the depletions attributable to supplemental use.

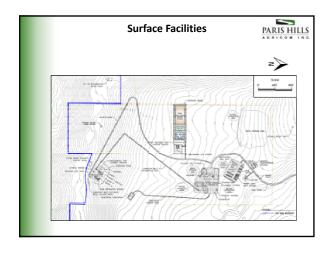


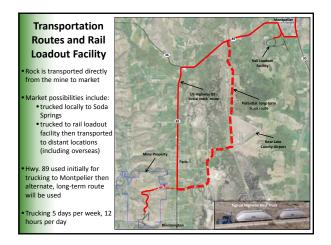


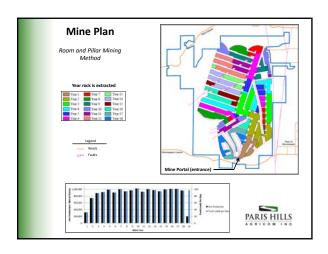




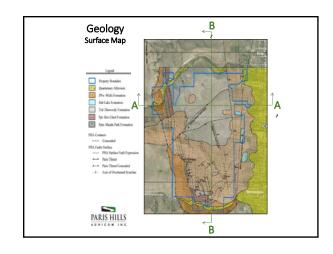


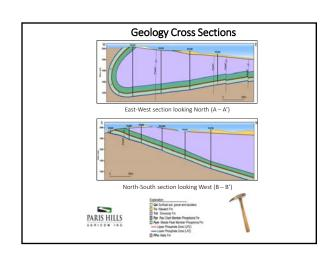





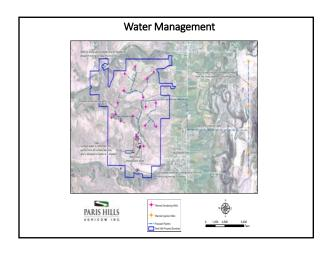


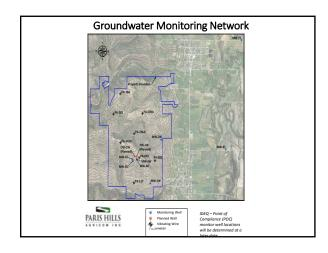


























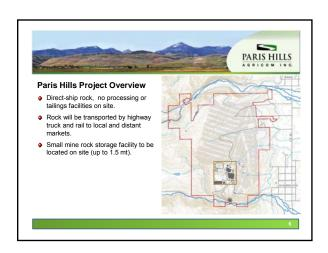


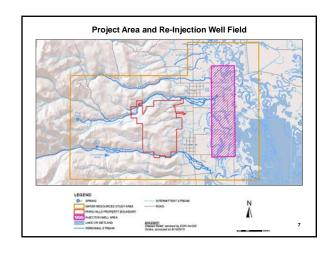


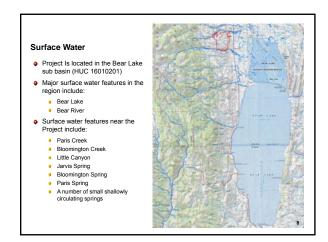





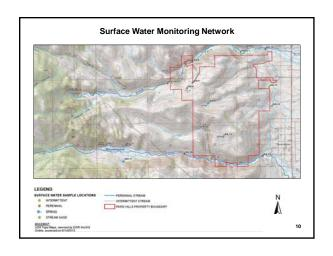


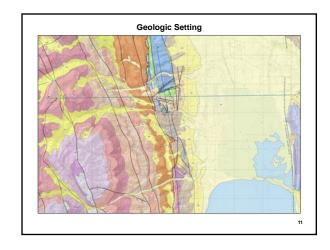


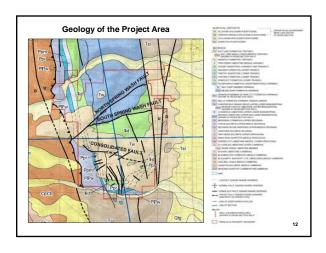


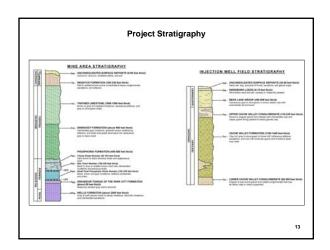


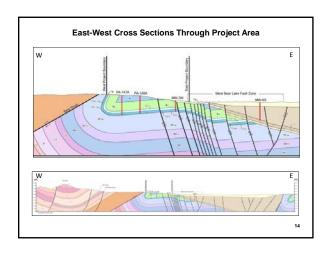


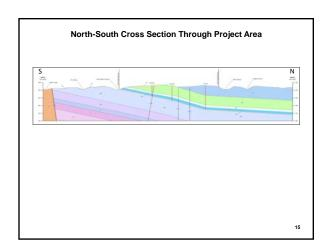




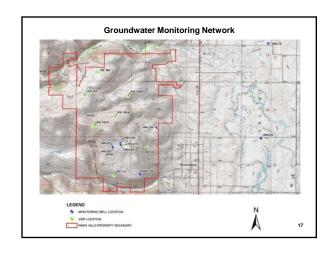





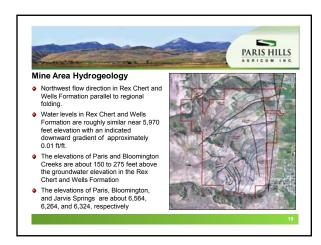





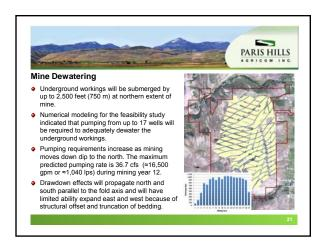


















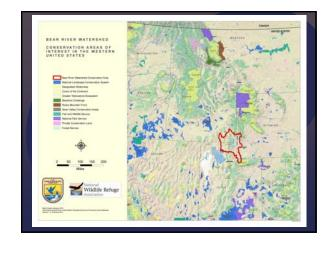




















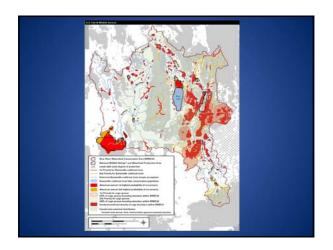


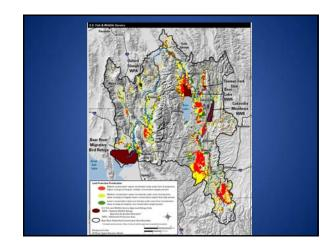






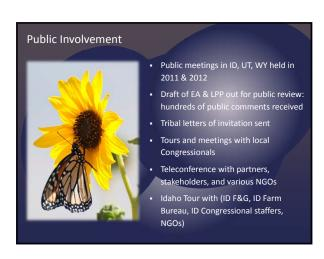
# Conservation Design Planning Habitat and Population Evaluation Team model of focal species: • American avocet (white-faced ibis, greater sandhill crane-wetland) • Greater sage-grouse, sage thrasher, (sage sparrow-uplands) • Bonneville cutthroat trout (leatherside chub, mountain whitefish, Utah sucker-riverine and riparian habitat) Threatened and Endangered Species- relatively few species federally listed species reside in or have home ranges that overlap the BRWCA: • Endangered: black-footed ferret. • Threatened: Canada lynx, grizzly bear, Maguire primrose, Ute ladies'-tresses, • Candidate: greater sage-grouse, whitebark pine, yellow-billed cuckoo • Proposed: wolverine, yellow-billed cuckoo





















# SUMMARY OF WATER YEAR 2013 BEAR LAKE OPERATIONS AND IRRIGATION ALLOCATION FOR 2014

Date	Hydrologic Information/Event	Contents (% of Full) Discharge (% of Normal)
10-01-12	Bear Lake Beginning Elevation - 5,915.90 ft.	881,841 af (62%)
11-09-12	Bear Lake Low Elevation - 5,915.50 ft. (see note 1)	854,751 af (60%)
	Rainbow Inlet Canal Discharge	69,800 af (27%)
	Bear River Discharge Below Stewart Dam	2,000 af
	Bear Lake Net Runoff (Computed Total Inflow less Lake Evaporation)	37,100 af (11%)
06-01-13	Bear Lake High Elevation - 5,917.20 ft.	970,690 af (68%)
	Outlet Canal Releases; 10/1/12-10/11/12; 10/31/12-11/5/12; 5/12/13-5/19/13; 5/24/13-9/30/13	250,000 af
06-25-13	Outlet Canal Maximum Release - 1,570 cfs	
	Bear Lake Storage Release (see note 2)	209,000 af
09-30-13	Bear Lake Ending Elevation - 5,912.69 ft.	667,093 af (47%)
	Bear Lake Settlement Agreement "System Loss" Volume (see note 3)	20,900 af

#### Notes for Table:

- 1 Low contents prior to start of storage.
- 2 Includes storage releases made through October 11, 2012 for use by Bear River Canal Company, includes water released from Alexander reservoir for irrigation use that was replaced by water from Bear Lake from October 31 to November 5, 2012.
- 3 Due to uncontrolled flow from (welcome) rain events. Whenever water flows below Cutler during the irrigation season any storage water in the system at Cutler is the first water out. Natural flow goes to irrigators.

#### **Current Status**

Bear Lake elevation as of November 17, 2013 was 5912.33 feet. The seasonal low elevation has not yet been confirmed, but will likely be 5912.32 which occurred November 16, 2013. The causeway is open and water is entering Bear Lake. The Bear Lake Outlet Canal is closed.

Alexander Reservoir Drawdown and Refill – Drawn down during irrigation season for irrigation purposes and refilled during irrigation season with the last foot refilled in late October.

Cutler Reservoir Drawdown - Began mid-October, will stay down until early 2014.

#### Scenario for 2014

Despite the reduction in water level at Bear Lake, the irrigation allocation could still be the maximum possible if spring runoff results in a spring maximum Bear Lake elevation above 5914.7, the elevation at which the allocation begins to be decreased. A full allocation for Irrigators is 245,000 AF less delivery losses for a total of 236,303 AF. Under a worst-case scenario, assuming a one-foot increase from the fall low, around 220,000 AF would be the irrigation allocation for 2014.